

Geolocation

Simona David





Who am I?

Simona David

- I love CTFs
- Bounty
- You can find me on social media but you will have to do your OSINT
- Security Researcher @Orange Services



Table of contents

- Why?
- Methodology
- How?
 - Methods
 - Tools
- Examples
- Q&A

Why this topic?

- It's fun
- I'm curious
- Fighting online propaganda, misinformation and fake news



Definition

Geolocation is the identification of the real-world geographic location of an object.

Set of geographic coordinates:

- Longitude
- Latitude

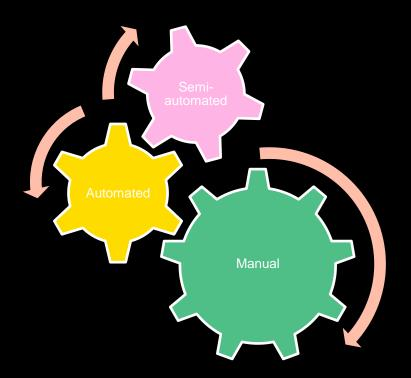


How?

Manual

Automated

Semi-automated



Methodology



Metadata

Exchangeable Image File Format (EXIF)

- Standardised way of storing useful metadata in digital image files
- Fastest and easiest way to geolocate
- Usually it is stripped out of the picture

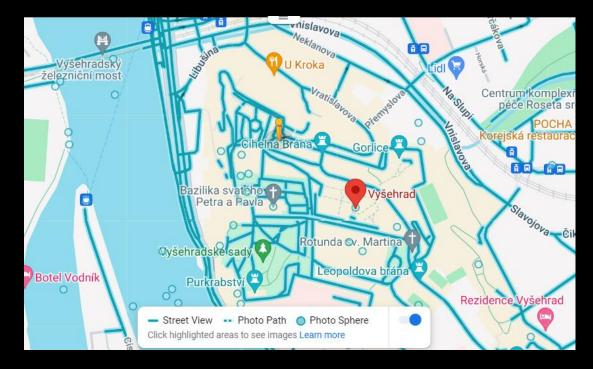


Example



Add a Caption

Saturday • 2	Adjust				
Apple iPho	ne 13				
Wide Camera — 26 mm £1.6 12 MP • 4032 × 3024 • 3,6 MB					
ISO 50			<i>∮</i> 1.6		
Vyšehrad			LBERTOV	Adjust	
Û	\odot		1		



Reverse image search Google Bing Yandex **Baidu**

Reverse image search

🗞 Find image source

Search

Text

Translate

Google

. Upload







CZECH REPUBLIC |...





XX Souhail Khmira on X:







Creative Jewish M... Hello Praque: A Walk



Panorama from Prague



(b.) Barrett Ishida Praque, Czech Republic



Did you find these results useful?

. -



B. Booking.com

Spacious Prague View

Apartment, Prague -...

See exact matches

WordPress.com

Mateo Flecha

-

G Ferreting Out the F...

Gardens of Prague -...

Getting Lost in the

11route.com Prague, Czech Republic - ElevenRoute

Freepik Premium Photo Prague Castle in the...

•• Flickr

Shutterstock

Prague Symbol: Over

28,766 Royalty-Free...

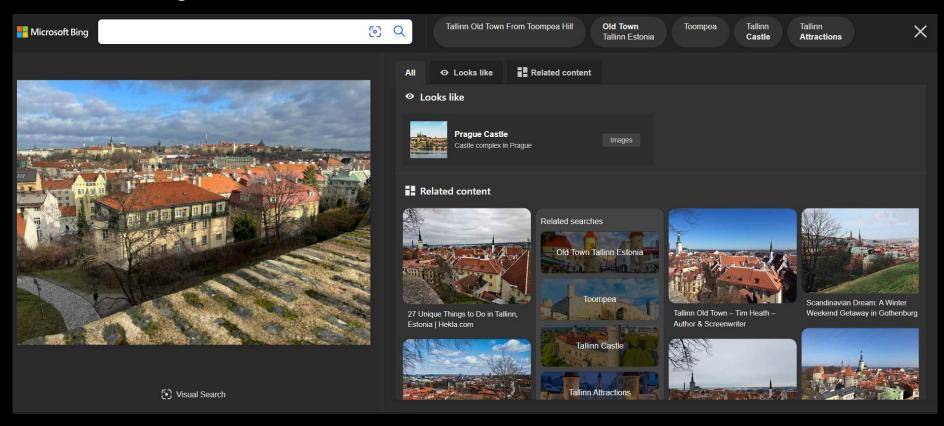
"The beautiful city of...



Yes No



Reverse image search



Landmarks

Learn your landmarks!

There are a lot of duplicates and we should be able to identify the replicas.



Landmarks – The Eiffel Tower?



Landmarks – The Eiffel Tower?

Previous picture: Slobozia, Romania This picture: Paris, France



Landmarks – Golden Gate Bridge?



Landmarks – Golden Gate Bridge?



Landmarks

The Leaning Towe of Pisa	Chicago, Illinois
Eiffel Tower	Las Vegas, Nevada Slobozia, Romania
Statue of Liberty	Visnes, Norway Odaiba, Japan
Parthenon	Nashville, Tennessee
Parthenon Christ the King Statue	Nashville, Tennessee Lisbon, Portugal

Landmarks

Arc de triomphe	New York Bucharest, Romania Las Vegas, Nevada
Taj Mahal	Dubai, UAE Dhaka, Bangladesh
Mount Rushmore	Chongqing, China
Stonehenge	Natural Bridge, Virginia
Tower Bridge	Suzhou, China

Methodology

- Context
- Foreground
- Background

Split the image in small sections and extract info:

- Fixed (shops, hotels)
- Movable (license plates)





- Language: Spanish
- Direction indicators with some landmarks?
- Restaurant advertisement
- Buildings with exposed brick facades
- Gloomy day, no sun shade











- The subway indicators are specific to London
- Restaurants advertisement
- Buildings with exposed brick facades
- Looks like a shopping street, a bit crowded











Summary

Think twice when posting a photo on any social media platform!

Pay attention to details. Find the exceptions.

Trust your intuition!



Resources

https://www.indicative.com/resource/geolocation/ https://www.canon-europe.com/pro/infobank/all-about-exif/

https://travelnoire.com/famous-landmark-replicas-around-the-world

https://www.thrillist.com/travel/nation/replicas-of-famous-landmarks-torre-eiffel-leaning-tower-of-niles-and-more

Questions?



Thank you!

